

Water Tower Apartments, LLC c/o Richard L. Few, Jr. Parker Poe 110 East Court Street Suite 200 Greenville, SC 29601

November 27, 2023

Dear Richard,

Amendments to the South Carolina Textiles Communities Revitalization Act provide the opportunity for tax credits for certain activities pertaining to a property that is located in a distressed area, as designated by the applicable council of governments. At their regular meeting on October 26, 2018, the Appalachian Council of Governments Board of Directors made these designations for Anderson, Cherokee, Greenville, Oconee, Pickens, and Spartanburg Counties.

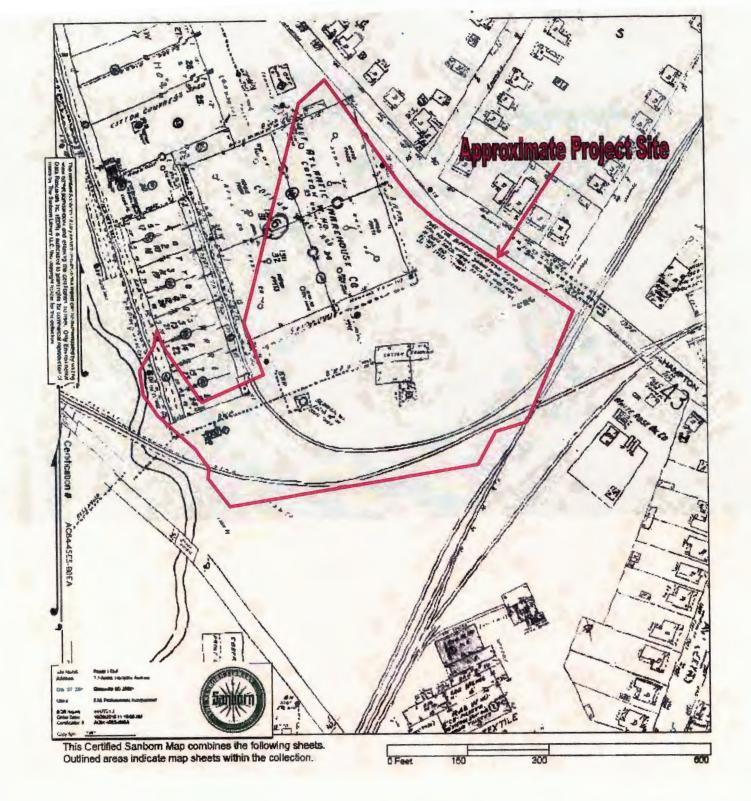
Through this correspondence, I am certifying that Greenville County tax parcels 0140000100100 and 0140000100200 are in a distressed area of the State of South Carolina as designated by the Board of Directors of the Appalachian Council of Governments.

If we may provide further assistance, please do not hesitate to let me know.

With regards,

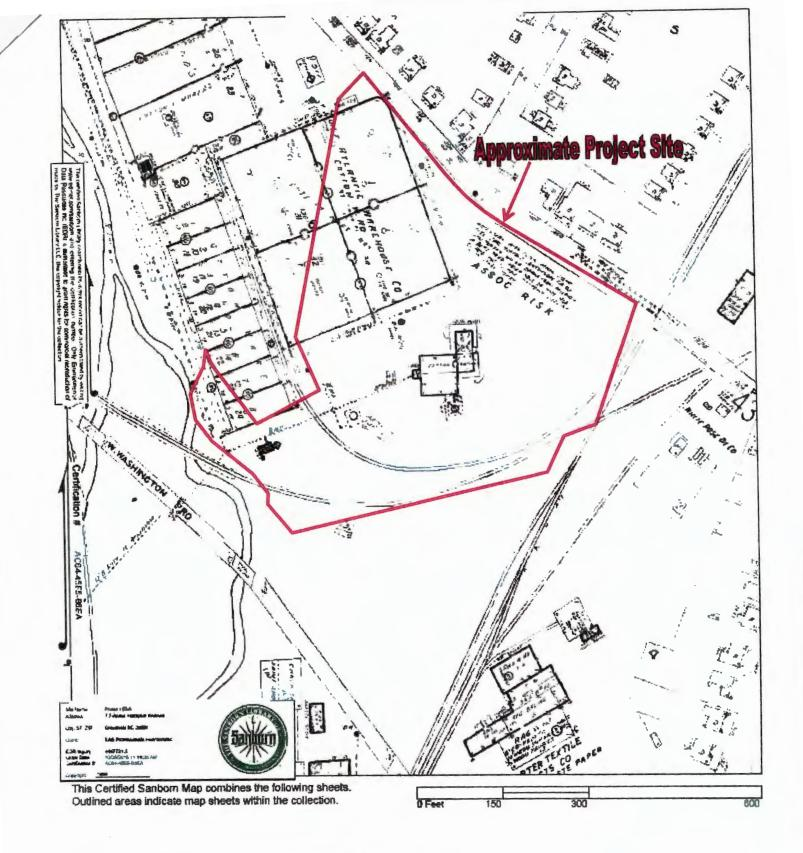
E. Brooke Ferguson

Economic Development Director



1961 Sanborn Map Project: Phase I ESA Location: 7.7-Acres +/-, Greenville, SC EAS Project No.: 15-630 Source: EDR SURVEYING • SPECIAL INSPECTIONS • LABORATORY North ♣ Project: Phase I ESA Location: 7.7-Acres +/-, Greenville, SC EAS Project No.: 15-630 Source: EDR Date: November 2015

& CONSTDUCTION MATERIALS TESTING




1969 Sanborn Map Project: Phase I ESA Location: 7.7-Acres +/- Greenville



GEOTECHNICAL and ENVIRONMENTAL ENGINEERING SURVEYING • SPECIAL INSPECTIONS • LABORATORY

Project:	Phase I ESA		
Location:	7.7-Acres +/-, Greenville, SC		
EAS Project No.:	15-630		
Source:	EDR		
Date:	November 2015		
~ ·	. 01		

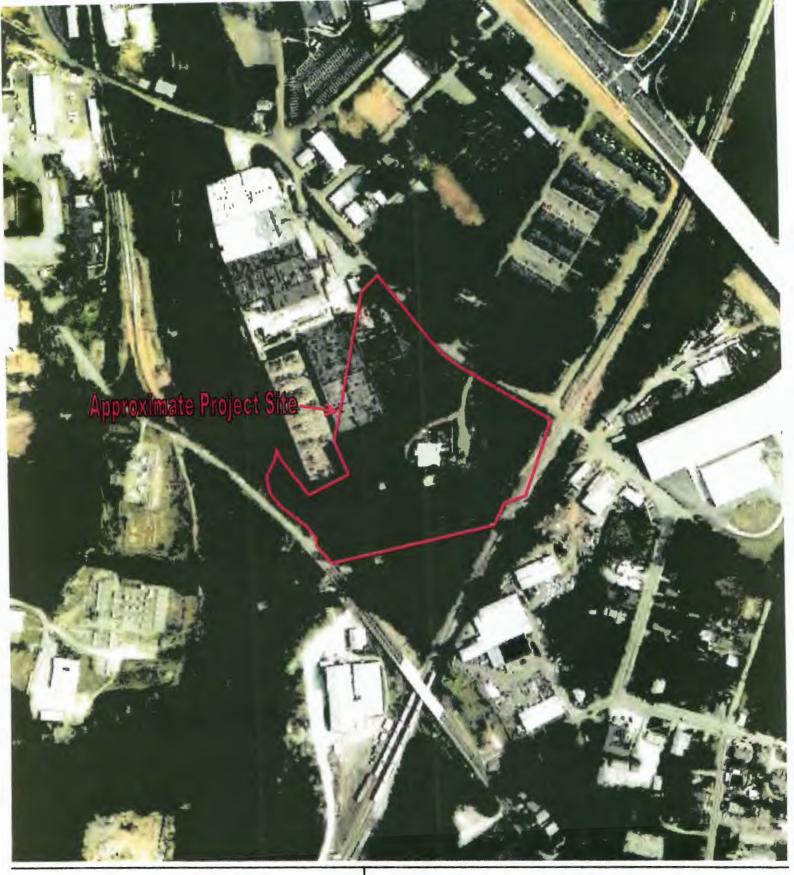


1943 Aerial



GEOTECHNICAL and ENVIRONMENTAL ENGINEERING SURVEYING • SPECIAL INSPECTIONS • LABORATORY

Project:	Phase I ESA
Location:	7.7-Acres +/-, Greenville, SC
EAS Project No.:	
Source:	EDR
Date:	November 2015
0	NEO TOTAL



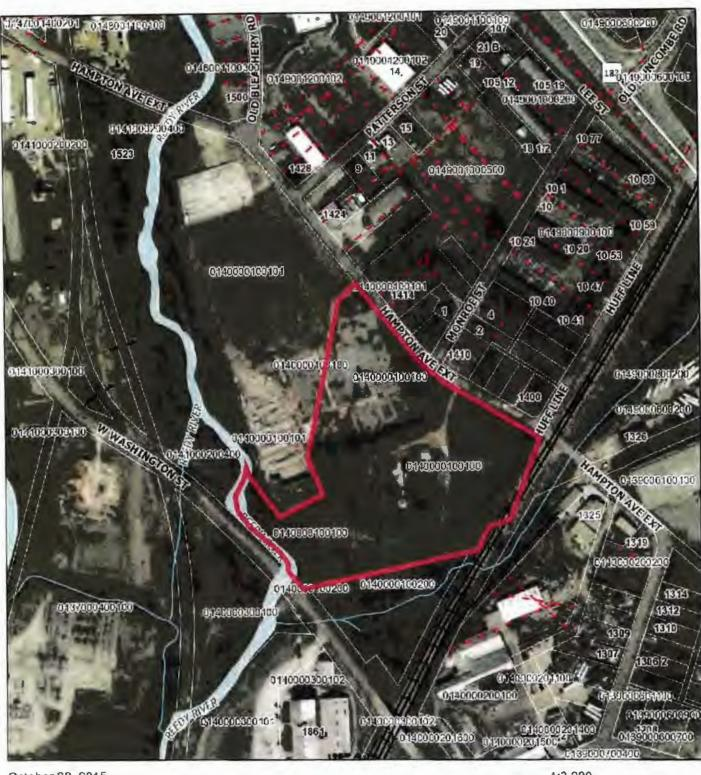
2005 Aerial






GEOTECHNICAL and ENVIRONMENTAL ENGINEERING SURVEYING • SPECIAL INSPECTIONS • LABORATORY

Project:	Phase I ESA
Location:	7.7-Acres +/-, Greenville, SC
EAS Project No.:	15-630
Source:	EDR
Date:	November 2015
01.	AITO



October 29, 2015



North



Tax Map No. 0140000100100

GEOTECHNICAL and ENVIRONMENTAL ENGINEERING SURVEYING • SPECIAL INSPECTIONS • LABORATORY

Project:	Phase I ESA	
Location:	7.7-Acres +/-, Greenville, SC	
EAS Project No.:	15-630	
Source:	Greenville County GIS	
Date:	November 2015	
· ·	. 0:	